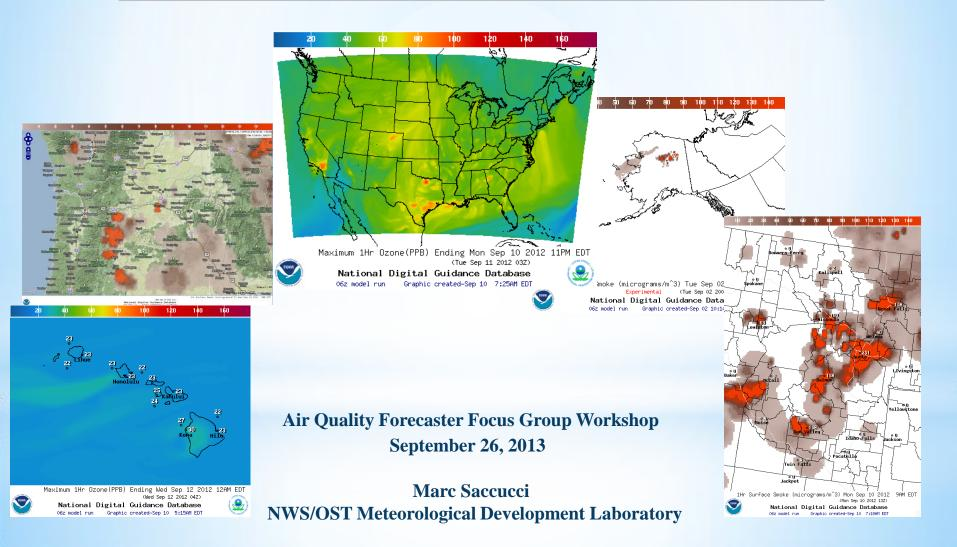
Air Quality Graphical Products

http://airquality.weather.gov/ |

http://airquality.weather.gov/expr/



Air Quality Images on the Web

* CONUS Operational Products

- 1hr/8hr Average Ozone Concentration
- Maximum 1hr/8hr Ozone Concentration
- 1hr Average Surface Smoke
- 1hr Average Vertical Smoke Integration
- 1hr Surface Dust
- 1hr Vertical Dust

CONUS Experimental Products

- 1hr/8hr Average Ozone Concentration

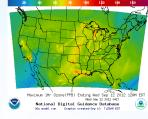
* Hawaii Operational Products

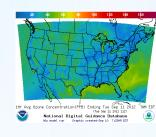
- 1hr Average Surface Smoke
- 1hr Average Vertical Smoke Integration
- 1hr/8hr Ozone Concentrations

* Alaska Operational Products

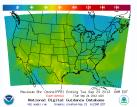
- 1hr Average Surface Smoke
- 1hr Average Vertical Smoke Integration
- 1hr/8hr Ozone Concentrations




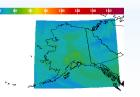














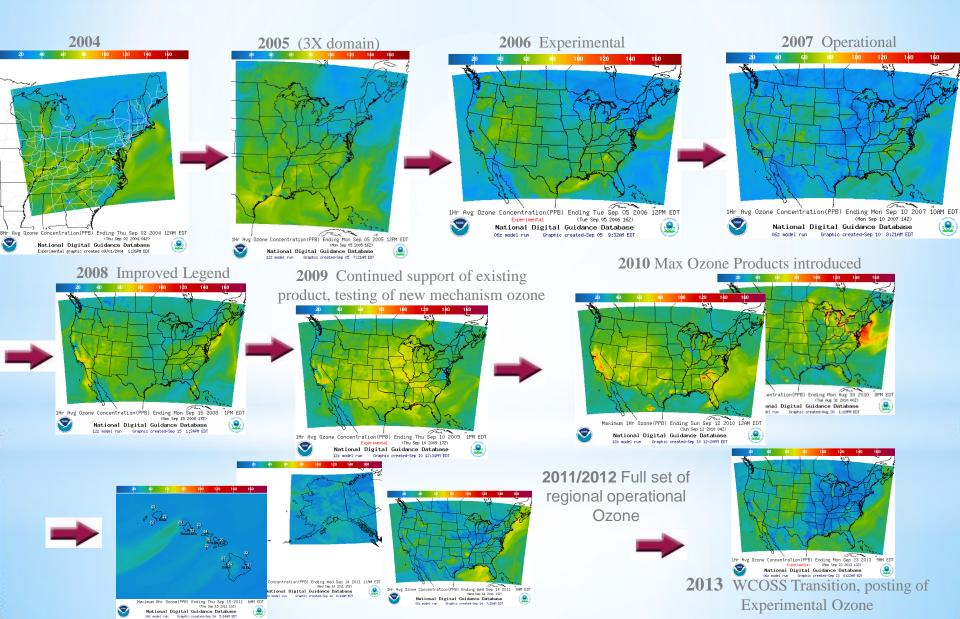
nio zio sio 4o zio 6o 7o eio sio 10o 11o 12o 13o 14o



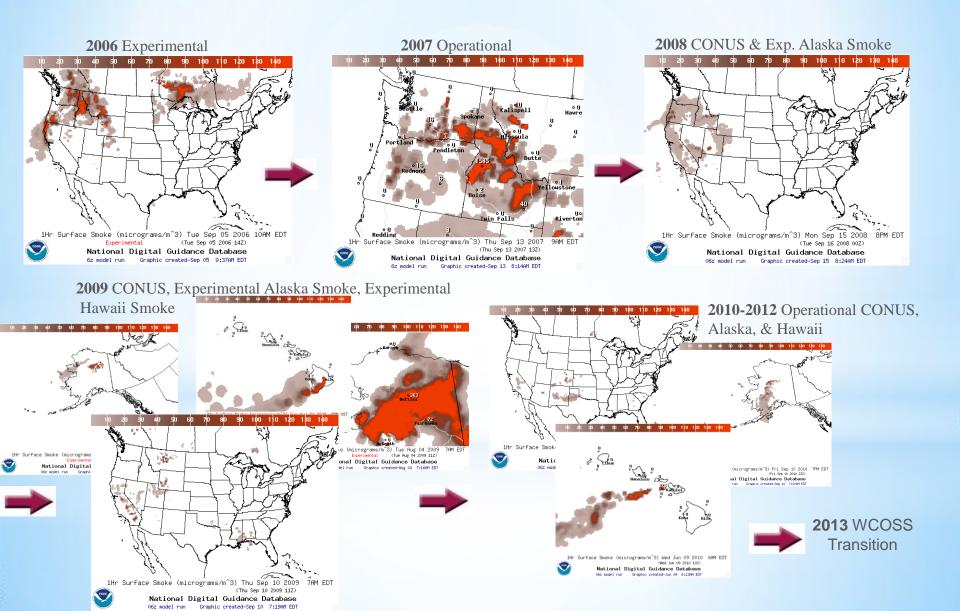




Ozone Online Graphics History



Smoke Online Graphics History

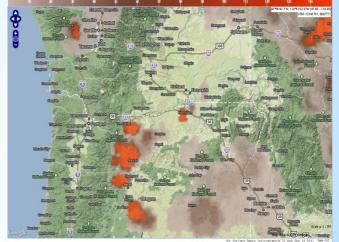


Next Generation of AQ on the Web

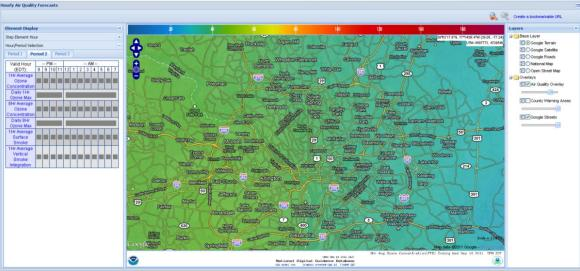
OME	FORECAST	PAST WEATHER	WEATHER SAFETY	INFORMATION CENTER	NEWS SE	ARCH ABOUT	
ther.gov -	ality Air Quality Foreca oposed replacemen		r Service Air Quality Foreca	st Guidance Page. Comments			Service
ational (CC	NUS) 👻 Max 1hr O	tone Y Ending	Sep 19, 8 PM EDT	I I hu Fri Sat	I I Sun M	I on Tue	-0
	1		1	121 141		ayers	»
		Chip Alina Garage	Citrano Vicanes Citrano Obertan Vicanes Rochester Ro	Confectors Exclanation Sectors (Stend Confectors) Sectors (Stend Sectors	Scale = 1 : 14M c, NEGI - Torms of Use	Coogle Satelite Coogle Roads Copen Street Map Coverlays Coverlays County Warning	ay Areas
	okmarkable URL	Definitions About Follow us on Facebook	FAQs Product 0	Description Document Survey	/Comments Page Hel	Map Options Prin	t Map
Pollov	v us on twitter	Follow us on Facebook				NWS F	SS FEED
	ERTS C	URRENT CONDITIONS	INFORMATION CENTER Space Weather	WEATHER SAFETY NOAA Weather Radio	NEWS Newsroom	ABOUT Organization	

Next Generation of AQ on the Web Goals

- Uses a PostgreSQL Database with PostGIS extensions to manage data
- Open Geospatial Consortium (OGC) Compliant Web Mapping Service (WMS)
- Possible expansion of NWS XML/SOAP Services to include Air Quality Data
- Uses Open Layers with a Google Maps Background



- Very Interactive zoom and roam/data interrogation
- Faster data refresh
- Mobile device support



Air Quality Guidance: Data access from weather.gov

Graphical Ozone & Smoke Guidance Displays:

http://airquality.weather.gov/ http://airquality.weather.gov/expr/

GRIB2 Data Download:

ftp://tgftp.nws.noaa.gov/SL.us008001/ST.opnI/DF.gr2/DC.ndgd/GT.aq/AR.conus ftp://tgftp.nws.noaa.gov/SL.us008001/ST.opnI/DF.gr2/DC.ndgd/GT.aq/AR.alaska ftp://tgftp.nws.noaa.gov/SL.us008001/ST.opnI/DF.gr2/DC.ndgd/GT.aq/AR.hawaii ftp://tgftp.nws.noaa.gov/SL.us008001/ST.expr/DF.gr2/DC.ndgd/GT.aq/AR.conus

Web Questions, Suggestions:

Email Marc.Saccucci@noaa.gov